Prospect Lake Road @ Goward Road

Wednesday, March 07, 2018



The data presented here is for information purposes only and should not be considered authoritative for construction, geotechnical, engineering, navigational, legal, or other site-specific uses. The information shared is owned by the Transportation Division of the Engineering Department at the District of Saanich. Accuracy is not guaranteed.

Major Route: Prospect Lake Road

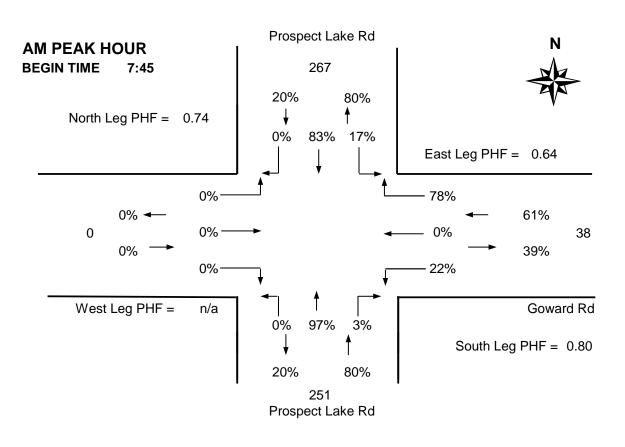
Minor Route: Goward Road

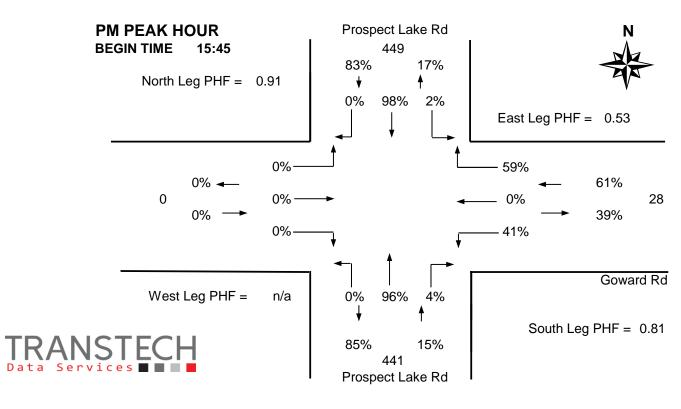
Date: Wednesday, March 7, 2018

Filename: Prospect Lake@Goward-Mar7-2018.xls Station #: TIN001409

Intersection Type: 3-leg east approach East/West Route: Goward Road

Weather: Cloudy and damp





Major Route: Prospect Lake Road Station #:

Minor Route: Goward Road

Date: Wednesday, March 7, 2018

Filename: Prospect Lake@Goward-Mar7-2018.xls

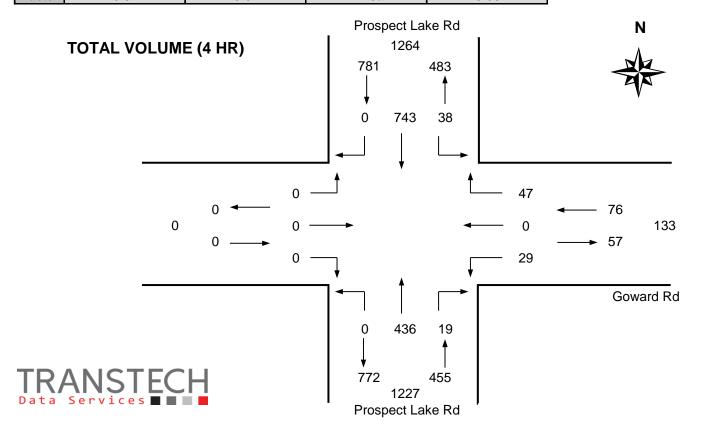
station #: TIN001409

Intersection Type:3-leg east approachEast/West Route:Goward RoadWeather:Cloudy and damp

Comments:

Vehicle Data

Time	Prosp	Prospect Lake Rd Prospect Lake Rd						Go	oward I	₹d								
Period	Fr	om No	rth	Fr	om Sou	uth	Fr	om We	est	From East 2			15 Min	Hourly	Hourly Pedestrian			3
Starting	Left	Thru	Right	Left	Thru	Right	Left	Thru	Right	Left	Thru	Right	Total	Total	N	S	W	Е
7:30	0	13			40	2				0		1	56	-	0	0		0
7:45	1	14			51	1				3		4	74 *	-	0	0		0
8:00	3	7			43	1				0		0	54 *	-	0	0		0
8:15	5	13			61	2				0		7	88 +	272	0	0		2
8:30	0	10			41	2				2		7	62 *	278	0	0		2
8:45	4	12			38	3				1		4	62	266	0	0		1
9:00	5	15			29	1				2		3	55	267	0	0		0
9:15	4	8			20	0				1		3	36	215	0	0		0
Total	22	92	0	0	323	12	0	0	0	9	0	29	487	-	0	0	0	5
Pk Hr	9	44	0	0	196	6	0	0	0	5	0	18	278 *	-	0	0	0	4
Pk Hr	0.45	0.79	n/a	n/a	0.80	0.75	n/a	n/a	n/a	0.42	n/a	0.64	0.79	* = Pea	k hou	ır		
Factor		0.74			0.80			n/a 0.64					+ = Peak 15 minutes					
15:30	3	77			13	0				3		0	96	-	0	0		0
15:45	1	91			18	0				1		3	114 *	-	0	0		1
16:00	2	94			20	1				3		5	125 +	-	0	0		0
16:15	0	83			12	1				0		1	97 *	432	0	0		1
16:30	5	98			15	1				3		1	123 *	459	0	0		1
16:45	3	85			11	1				5		3	108	453	0	0		0
17:00	1	68			10	1				4		2	86	414	0	0		0
47.45	1	55			14	2				1		3	76	393	0	0		0
17:15	ı .	00																
Total	16	651	0	0	113	7	0	0	0	20	0	18	825	-	0	0	0	3
			0	0	113 65	7 3	0	0	0	20 7	0	18 10	825 459 *	-	0	0	0	3
Total	16	651			65			~						-	•			



Major Route: Prospect Lake Road

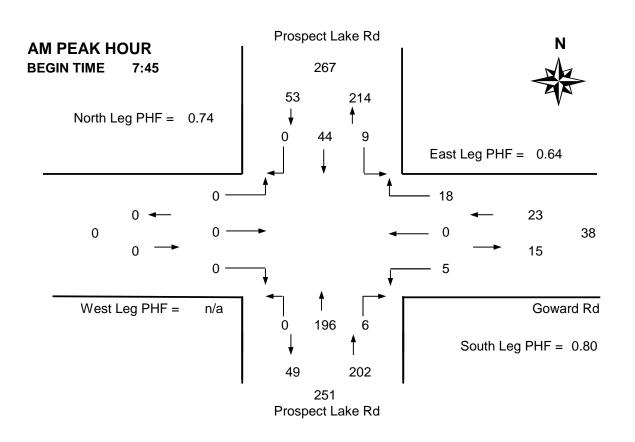
Minor Route: Goward Road

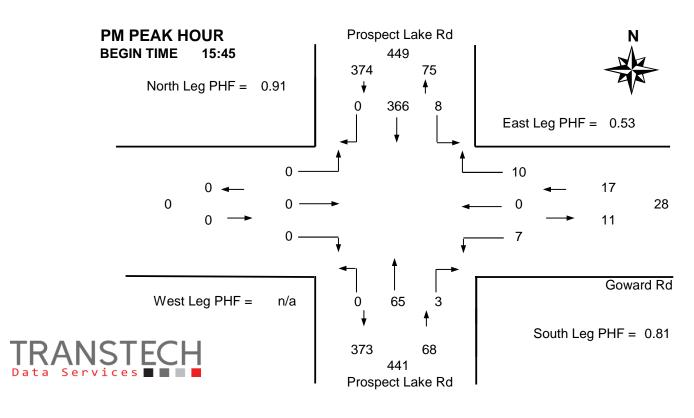
Date: Wednesday, March 7, 2018

Filename: Prospect Lake@Goward-Mar7-2018.xls

Station #: TIN001409

Intersection Type: 3-leg east approach
East/West Route: Goward Road
Weather: Cloudy and damp





Major Route: Prospect Lake Road

Minor Route: Goward Road

Date: Wednesday, March 7, 2018

Filename: Prospect Lake@Goward-Mar7-2018.xls

Station #: TIN001409

Intersection Type: 3-leg east approach
East/West Route: Goward Road
Weather: Cloudy and damp

Comments:

Bicycle Data

Time	Prosp	ect La	ke Rd	Prospect Lake Rd						Go	oward I	Rd		
Period	From North			From South			From West			From East			15 Min	Hourly
Starting	Left	Thru	Right	Left	Thru	Right	Left	Thru	Right	Left	Thru	Right	Total	Total
7:30	0	0			0	0				0		0	0	-
7:45	0	0			0	0				0		0	0	-
8:00	0	0			1	0				1		0	2	-
8:15	0	0			0	0				0		0	0	2
8:30	0	0			0	0				1		0	1 *	3
8:45	0	0			0	0				0		0	0 *	3
9:00	0	0			1	0				0		0	1 *	2
9:15	1	0			2	0				0		0	3 +	5
Total	1	0	0	0	4	0	0	0	0	2	0	0	7	-
Pk Hr	1	0	0	0	3	0	0	0	0	1	0	0	5 *	-
15x4	4	0	0	0	8	0	0	0	0	4	0	0	12 +	-

15:30	0	0			0	0				0		0	0 *	-
15:45	0	1			0	0				0		0	1 +	-
16:00	0	0			0	0				1		0	1 *	-
16:15	0	1			0	0				0		0	1 *	3
16:30	0	0			0	0				0		0	0	3
16:45	0	0			0	0				0		0	0	2
17:00	0	1			1	0				0		0	2	3
17:15	0	0			0	1				0		0	1	3
Total	0	3	0	0	1	1	0	0	0	1	0	0	6	-
Pk Hr	0	2	0	0	0	0	0	0	0	1	0	0	3 *	-
15x4	0	4	0	0	0	0	0	0	0	4	0	0	4 +	

4 Hr 1 3 0 0 5 1 0 0 0 3 0 0 13 2	26
-----------------------------------	----

